The acidic waters in Italy: a brief overview

Le acque acide in Italia: una breve panoramica

Magi F., Cabassi J., Capecchiacci F., Caponi C., Giannini L., Nisi B., Venturi S., Pandeli E., Ricci A., Tassi F., Vaselli O.

Riassunto: Lo scopo di questo lavoro è quello di fornire una breve panoramica relativa alla geochimica delle acque acide italiane, sia in base alla letteratura esistente che a dati originali. Le acque acide, in Italia come in altre zone del mondo, sono relativamente comuni e associate a vari contesti geologici. A causa delle loro peculiari caratteristiche chimiche, queste acque possono costituire un serio pericolo per gli ecosistemi naturali. Lungo la catena Appenninica, i settori occidentali (interni) della Penisola Italiana sono caratterizzati da un'anomalia del gradiente geotermico che

Francesco MAGI

Università degli Studi di Pisa, Dipartimento di Scienze della Terra Via S. Maria, 53 – 56126 Pisa (Italy) CNR-IGG, Sezione di Sezione di Pisa, Via Moruzzi 1 - 56126 Pisa (Italy) Università degli Studi di Firenze Dipartimento di Scienze della Terra Via G. La Pira, 4 – 50121 Firenze (Italy) francesco.magi@dst.unipi.it; francesco.magi@unifi.it

Jacopo CABASSI

Francesco CAPECCHIACCI Enrico PANDELI Franco TASSI

Orlando VASELLI

Università degli Studi di Firenze Dipartimento di Scienze della Terra Via G. La Pira, 4 – 50121 Firenze (Italy) CNR-IGG, Sezione di Firenze, Via G. La Pira, 4 – 50121 Firenze (Italy): jacopo.cabassi@igg.cnr.it capecchiacci@unifi.it enrico.pandeli@unifi.it franco.tassi@unifi.it orlando.yaselli@unifi.it

Chiara CAPONI

Università degli Studi di Firenze Dipartimento di Scienze della Terra Via G. La Pira, 4 - 50121 Firenze (Italy) chiara.caponi@unifi.it

Luciano GIANNINI

CNR-IGG, Sezione di Firenze, Via G. La Pira, 4 - 50121 Firenze (Italy) luciano.giannini@gmail.com

Barbara NISI

CNR-IGG, Sezione di Sezione di Pisa, Via Moruzzi 1 - 56126 Pisa (Italy) barbara.nisi@igg.cnr.it

Stefania VENTURI

CNR-IGG, Sezione di Firenze, Via G. La Pira, 4 - 50121 Firenze (Italy) stefania.venturi@igg.cnr.it

Andrea RICCI

Università degli Studi di Bologna - BiGEA, Dipartimento di Scienze Biologiche, Geologiche ed Ambientali Piazza di Porta S. Donato, 1 - 40126 Bologna BO (Italy) andrea.ricci34@unibo.it

Ricevuto/Received: 01 December 2018-Accettato/Accepted: 16 December 2018 Pubblicato online/Published online: 19 December 2018

This is an open access article under the CC BY-NC-ND license: http://creativecommons.org/licenses/by-nc-nd/ $\!4.0/$

© Associazione Acque Sotterranee 2018

Acque Sotterranee - Italian Journal of Groundwater (2018) - AS27- 363: 33 - 47

perlopiù coincide con le aree interessate da magmatismo Neogenico-Quaternario ed attuale. Questo spiega la presenza di (i) emissioni di gas e acque termali ricche in CO2 e, subordinatamente, H₂S, (ii) campi geotermici (es. Larderello e Monte Amiata) e (iii) giacimenti minerari (es. giacimenti a ferro e solfuri misti dell'Isola d'Elba e Colline Metallifere). Le acque acide (a pH ≤5) legate ad aree vulcano-geotermiche sono caratterizzate rispettivamente da temperature all'emergenza mediamente comprese fra 10 e 96 °C e da salinità che vanno da <1 a circa 30 g/L e, in genere, mostrano composizioni chimiche appartenenti alle facies Ca-SO₄, NH₄-SO₄ or Na-Cl. Solitamente, questi fluidi sono associati a "polle gorgoglianti" in virtù dell'interazione di gas di origine profonda con acquiferi superficiali e/o acque meteoriche. Queste acque sono arricchite in metalli pesanti e metalloidi. Valori di concentrazione particolarmente elevati di tali elementi si registrano anche in acque acide di miniera (appartenenti alla categoria delle Acid Mine Drainage l.s. e Acid Rock Drainage), emesse in corrispondenza di distretti minerari oramai in abbandono, prevalentemente situati in Sardegna (non inclusi nel presente lavoro), Toscana ed Alpi nord-occidentali. I valori di pH raggiungono valori sino a 2.08 con concentrazioni variabili di solidi disciolti totali. Da un punto di vista composizionale, le facies dominanti sono Na-SO4, Ca(Mg)-SO4 o Mg(Ca)-SO4, dovute principalmente a processi ossidativi a carico di solfuri polimetallici.

Keywords: : Italy, acidic waters, geothermal systems, volcanic areas, acidic mine drainage.

Parole chiave: Italia, acque acide, sistemi geotermici, aree vulcaniche, drenaggio acido di miniera.

Abstract: The present study is aimed at providing a brief overview of the Italian acidic waters based on literature and unpublished data. Acidic waters in Italy, as elsewhere, are relatively common and associated with extremely variable geological settings. Owing to their peculiar features, these waters may seriously affect the environment and the ecosystems.

Along the Apennine belt, the western and inner sectors of the Italian peninsula record an anomalous geothermal gradient, mostly overlapping with the Neogene-to-present magmatism, that explains the presence of a huge amount of $CO_2(H_2S)$ -rich gas and thermal water discharges, geothermal fields (e.g. Larderello and Mt. Amiata) and ore deposits (e.g. Fe- and polymetallic sulfides, e.g. Elba Island and Colline Metallifere). Acidic waters (pH \leq 5) from volcanic and geothermal areas show outlet temperatures and Total Dissolved Solids (TDS) from 10 to 96 °C and

<1 to $\approx 30 \text{ g/L}$, respectively, with a chemical composition usually belonging to the Ca-SO₄, NH₄-SO₄ or Na-Cl facies. Frequently, they are related to bubbling and boiling pools due to the interaction between deepsourced gases and shallow aquifers or meteoric waters. Concentrations of heavy metals and metalloids are in most cases high. Extremely high contents of metals are also recorded for those acidic waters that characterize the main Italian mining districts, mostly located in Sardinia (not included in the present study), Tuscany and NW Alps, where they are related to Acid Mine Drainage l.s. or Acid Rock Drainage. The pH values are as low as 2.08, with variable TDS concentrations. Compositionally, they are Na-SO₄, Ca(Mg)-SO₄, and/or Mg(Ca)-SO₄ waters, prevalently due to oxidative processes affecting polymetallic sulfides.

Introduction

Although quite widespread worldwide, low pH acidic waters represent a peculiar category of geo-fluids, since they are commonly found in correspondence of tectonically active areas, where their occurrence is thought to be mainly associated with the presence of volcano-hydrothermal systems (e.g. Giggenbach et al. 1990; Hedenquist and Aoki 1991; Marini et al. 2003a; Bienowski et al. 2005; Nordstrom et al. 2009). However, acidic waters are also commonly encountered in dismissed or active structures (e.g. wells and/or tunnels) related to mining districts (Nordstrom and Alpers 1999a-b; Nordstrom 2011) and known as Acid Mine Drainage (AMD), although ore exploitation processes do not necessarily imply the formation of strongly acidic waters (Nordstrom and Alpers 1999 a-b).

Low pH-waters are also considered powerful and predictive tracers for geothermal prospection purposes of unexplored areas, especially when occurring in flat plains with apparently no significant hydrothermal emergences at the surface (Minissale et al. 2013; Minissale 2018).

A more or less remarkable acidification of groundwater can be regarded as a useful seismic precursor to be carefully evaluated along with other hydrogeological (e.g. flow rates) and chemical-physical parameters (such as temperature, Eh, salinity, concentrations of dissolved metals and chemicalisotopic characteristics of the associated gaseous compounds), in the framework of routine monitoring (e.g. Federico et al. 2004; Barberio et al. 2017; Pierotti et al. 2017). Eventually, naturally or anthropogenic-derived acidic fluids can act a strong environmental impact (e.g. Feasby et al. 1991; Nordstrom 2011).

The Italian peninsula is characterized by the occurrence of volcanic-geothermal systems, which host a large variety of hydrothermal manifestations (e.g. Minissale et al. 2004 and references therein), often associated with epithermal ore deposits (e.g. Lattanzi 1999; Tanelli et al. 2001).

The intent of this study is to summarize the most significant geochemical features of the acidic waters discharging from the main Italian volcanic-geothermal and mining areas, with the exception of those occurring in the dismissed mining districts from Sardinia, for which the reader can refer to some recently published papers (e.g. Lattanzi 1999; Frau 2000; Cidu et al. 2012 and references therein). Consequently, fifteen representative water samples (Fig. 1), related to different areas of Italy, were considered. It is to mention this brief overview does not want to be exhaustive of all the Italian acidic waters since the main aims of this paper are to highlight the importance of these fluids in terms of geochemical processes involved in their formation and their potential environmental impact

Geological and geothermal outlines of the study areas

In the following paragraphs, an overall description of the main geological-geothermal features of different selected areas, whose location is reported in Fig. 1, is provided.

The Larderello-Travale geothermal field

The Larderello-Travale field, located in the inner portion of the Apenninic orogenic belt, is the largest and most important geothermal system in Italy and one of a few superheated geothermal systems in the world, together with "The Geysers" in California (e.g. Romagnoli et al. 2010).



Fig. 1 - Satellite image map of Italy where the location of the selected 15 samples is reported. Symbol Legend: acid mine drainage (green circles), cold bubbling pools or cold gas-charged spring waters (cyan circles), thermal springs/bubbling pools (fuchsia dia-monds), steam-heated pools/steam-vents (red triangles).

Fig. 1 - La figura mostra una carta schematica dell'Italia (immagine satellitare) in cui vengono riportate le 15 differenti ubicazioni dei campioni. Legenda: drenaggio acido di miniera (cerchietti verdi), polle gorgoglianti e acque fredde ricche in gas (cerchietti azzurri), sorgenti termali e bubbling pools (rombi fucsia), steamheated pools/ steam-vents (triangoli rossi). The area is affected by (i) an anomalous heat flow (more than 1,000 mW/m²) (Baldi et al. 1995), (ii) a thermal gradient up to 300 °C/km and (iii) the occurrence of thermal springs, acidic and boiling steam-heated pools, mud pools (namely "lagoni") and steam vents (Duchi et al. 1986, 1992), related to the emplacement, during the Mio-Pliocene post-orogenic magmatism, of granitic stocks (3.8 - 1.3 Ma; Villa and Puxeddu 1994; Gianelli and Laurenzi 2001; Dini et al. 2004, 2005) at depth between 3 and 8 km (K-horizon bright spot; Batini et al. 2003, and references therein).

The Larderello-Travale geothermal field is mainly fed by meteoric waters, even though a mixture of thermometamorphic and magmatic fluids was also recognized in the reservoir fluids (Minissale 1991b; D'Amore and Bolognesi 1994). This system consists of two different geothermal reservoirs: i) a shallow aquifer (500-1500 m), hosted in the Mesozoic carbonate-evaporite rocks, characterized by temperature (T) and pressure of 220-260 °C and of 30-60 bars, respectively, and ii) a deep aquifer (> 3,000 m) within the Paleozoic metamorphic rocks, with temperature of 300-350 °C and pressure up to 40-70 bars (Barelli et al. 1995c; Bertani et al. 2005). According to Bertani et al. (2016) the current installed capacity in Larderello-Travale field is about 800 MW.

The Mt. Amiata geothermal field and mining district

The area (about 50 km south of Siena) is affected by an anomalous geothermal gradient (ranging from 300 up to 400 °C/km; e.g. Burgassi et al. 1970; Calamai et al. 1970) and high heat fluxes (up to 600 mW/m²; Baldi et al. 1995), being these features intimately linked to the presence of the Quaternary Mt. Amiata volcano-plutonic system (Gianelli et al. 1988). Here, at depth, a high-enthalpy water-dominated geothermal field is hosted. According to Barelli et al. (2010), the hydrothermal system consists of: i) a shallow reservoir located in the Mesozoic carbonate-evaporite formations at depth of ~1,000 m b.g.l., with temperatures between 150 and ~230 °C and ii) a deeper reservoir, hosted within the metamorphic basement (~3,000 meters b.g.l.), with T ranging from 300 to 360 °C and hydrostatic pressures around 200-250 bars (Batini et al. 2003). As in the Larderello-Travale area, ENEL Green Power Ltd. (The National Italian Electricity Board) operates the geothermoelectric power generation, with an installed capacity of 121 MW (Bertani et al. 2016).

In the past, the Mt. Amiata area was also known for being the fourth most important mercury mining district worldwide, where Sb-Hg ores (e.g. Tanelli 1983; Dini et al. 2005) were exploited since the mid-'800s until 1977, mostly in the Abbadia San Salvatore mining area. In the last decades, several works focused on the environmental issues related to the past mining activities in the area (for further information the reader may refer to, e.g. Rimondi et al. 2012; 2014; 2015; Vaselli et al. 2013; 2015; 2017; Chiarantini et al. 2017 and references therein), clearly demonstrating the impact on the local ecosystems.

Currently, several hydrothermal features, such as diffuse and intense punctual degassing (e.g. bubbling pools), still occur all around the extinct volcano edifice (Frondini et al. 2009; Tassi et al. 2009). At places, huge volumes of $CO_2(H_2S)$ -rich gas are similarly discharged in correspondence to dismissed mining structures (e.g. wells and borehole), such as that named "Acqua Passante" and "Ermeta" (Nisi et al. 2014), close to the Abbadia San Salvatore mining area.

Viterbo area (Vicano-Cimino Volcanic District, VCVD)

Among the most important volcanic centers of Latium region (central Italy), the Cimino Complex (age 1.35 to 0.94 Ma; Nicoletti 1969) is made up of a sequence of rhyodacitic domes, ignimbrites and olivine-latitic lavas (Cimarelli and De Rita 2006), whereas the younger Vicano Complex (0.42-0.09 Ma; Laurenzi and Villa 1987) mainly consists of leucitites, phono-tephrites and leucite-phonolites (Perini et al. 2000). The area is part of a Tuscan-Roman thermally anomalous province, where the past volcanism and the current thermal emissions are structurally controlled by high-angle NEstriking faults under a prevailing extensional regime (Minissale et al. 2004). The VCVD area was extensively investigated in the past (mid-'50s) by the principal national Italian drilling companies (e.g. ENI-AGIP and Enel Ltd.) for the assessment of geothermal resources (Cinti et al. 2014 and references therein). According to exploratory data, T to up to 218 °C were encountered during the drilling operations of the 2,153 m deep Cimino 1 well, which are in good agreement with the geo-thermometric results obtained by Cinti et al. (2014), showing evidence of deep equilibration for the reservoir fluids at temperatures slightly lower than 200 °C.

Solfatara crater and Pisciarelli vent (Campi Flegrei)

Solfatara crater is a tuff cone (4 ka; Rosi and Sbrana 1987) pertaining to the 12 km-wide Campi Flegrei caldera, whose origin is directly related to two main eruptive stages: (i) Campanian Ignimbrite (39 ka; De Vivo et al. 2001) and (ii) the Neapolitan Yellow Tuff (14.9 ka; Deino et al. 2004), respectively. The area is characterized by a strong hydrothermal activity resulting in the occurrence of thermal springs, steamheated pools and fumaroles with temperature up to 150-160 $^{\circ}$ C (e.g. Chiodini et al. 2011; Valentino and Stanzione, 2003, 2004; Vaselli et al. 2011; Venturi et al. 2017).

The multilayered system consists of two main saline reservoirs: i) a shallower one (<2,000 m depth), mainly fed by meteoric waters with minor contributions from seawater and ii) a hyper-saline deeper one (>2,000 m depth), that shows evidence of deep fluids input (Caprarelli et al. 1997) from a heating magma chamber, likely in correspondence to the top of the Mesozoic carbonate substratum (ca. 5 km depth; Rosi et al. 1983; Rosi and Sbrana 1987; Scandone et al. 1991). Hot fluids with T between 250 and 420 °C, respectively, were encountered by exploratory drillings (Guglielminetti 1986) whilst pressure values up to 250 bars were computed (Caliro et al. 2007). The volcanic apparatus is affected by intense degassing, both diffuse and punctual, yielding a daily CO₂ output ranging from 1,116 \pm 138 to 1,524 \pm 164 t/d (Cardellini et al. 2017). During the last 2,200 years, Campi

Flegrei were also affected by strong bradyseismic (vertical ground displacements) events, such as that occurring in 1982-1984 (Barberi et al. 1984; Chiodini et al. 2003), when the ground lifted up more than 2 m downtown Pozzuoli. Since then, the volcanic surveillance was intensified and currently, geochemical, ground deformation and geophysical monitoring activities to constrain and forecast the dynamics of the new unrest phase (Chiodini et al. 2017b, and references therein) are carried out.

Three mud pools discharging acidic fluids occur in the central portion of La Solfatara (Tassi et al. 2016 and references therein), although the most impressive and spectacular hydrothermal occurrence in the Campi Flegrei is represented by the Pisciarelli steam-vent, which is associated with acidic pools. This steam-jet was affected by several fluctuations over the last few years, as documented by Chiodini et al. (2017).

Vulcano (Eolie Islands)

Vulcano Island is the southernmost of the Aeolian Islands and its genesis is related to an arc-subduction volcanism (Keller 1980; Beccaluva et al. 1985; De Astis 1995). The structure of the island consists of a sequential superimposition of different calderas such as those of Piano and La Fossa, which are the most important over a period ranging from 120 Ka up until the present time (e.g. De Astis et al. 1997). Compositionally, the volcanic rocks include calc-alkaline, high-K calc-alkaline, shoshonitic and potassic series (Keller 1980; Francalanci et al. 1989; 1993; Fulignati et al. 1998). After the last eruption (1888-90; e.g. De Astis et al. 1997), intense fumarolic activity is prevalently displayed in correspondence to La Fossa crater. The gas emissions currently show outlet temperatures up to 400 °C with a dry gas fraction dominated by CO2 and relatively high concentrations of SO₂, H₂S, HCl and HF (e.g. Capasso et al. 1997, 1999; Inguaggiato et al. 2012). During the last decades, compositional variations of the fumarolic discharges were recorded and initially attributed to a volcanic unrest in the late eighties-early nineties, because of a sudden increase of the outlet temperatures of the fumarolic discharges from about 300 °C in 1987 (Barberi et al. 1991) to up to 690 °C in 1993 (Chiodini et al. 1995). A low-temperature fumarolic field is located at Baia di Levante and shows typical hydrothermal features, being characterized by H2O, CO2 and H₂S with relatively high CH₄ contents (e.g. Capaccioni et al. 2001), likely due to interaction processes between deep sourced fluids and a shallow boiling aquifer (Capasso et al. 1997, 2001; Chiodini et al. 1995).

According to geothermal exploratory wells (Vulcanol, Portol, Vu2bis), drilled in the '50s at Baia di Levante (AGIP-Sommaruga 1984), the Vulcano geothermal system consists of three aquifers: i) shallow cold (\approx 10 m thick), ii) intermediate (100 m deep) and iii) deep (\sim 200 °C at > 200 m depth).

Panarea Island

Panarea Island is part of a stratovolcano (20 km long \times 2,000 m high) (Gabbianelli et al. 1993; Gamberi et al. 1997) related to a subduction arc-magmatism of the Peloritanian

arc, started at 400 Ky (Gabbianelli et al. 1990). The volcanic complex includes both the main island of Panarea (dated 100-150 Ky and formed by the superimposition of several dacitic domes) and other islets and reefs (Basiluzzo (50 Ky), Dattilo, Bottaro, Lisca Bianca, Lisca Nera, and Panarelli) that are emerging around a submarine fumarolic field. These reefs consist of K calc-alkaline dacite and porphyritic basalticandesite lavas (Calanchi et al. 1999). The main fumarolic field of this volcanic complex is nested in a 1 km-wide depression, located 2 km off the eastern coast of Panarea, where the maximum seafloor depth is at about 30 m. Fluids are discharging in correspondence to numerous vents along a NNE and NW-SE trending fracture zone (Lanzafame and Rossi 1984). In November 2002, the system was affected by a sudden and violent paroxysmal gas burst (Caliro et al. 2004; Capaccioni et al. 2005, 2007; Tassi et al. 2009).

The Tuscan and Ligurian mining districts (Alpi Apuane, Campiano-Colline Metallifere, Rio Marina - Elba Island, Libiola mine – Genoa, Liguria)

The whole Tuscan area has always represented a "hot-spot" for mining and metallurgic industries since the Neolithic Age when Cu and, thereafter, Fe, Mn, Sn, Pb, Sb, Ag, Hg-bearing minerals were extracted from around 2,500 to 800 years BC (Cipriani and Tanelli 1983). The presence of large volumes of ore deposits in Tuscany is thought to be associated with the Mio-Pleistocene anatectic magmatism and occurred in the inner (western) sector of this region, namely Colline Metallifere (Tanelli 1983, 2001 and references therein). The ore bodies are frequently hosted within the Mesozoic carbonate-evaporite sequences (e.g. within the Calcare Cavernoso formation) and secondarily, in the upper levels of the Paleozoic basement (e.g. Verrucano s.s) (Tanelli 1977, 1983). Tectonically-driven hydrothermal processes likely leached and mobilized heavy metals and metalloids from the Paleozoic phyllites, leading, for example, to the emplacement of Hg-(Sb) epithermal ores in the Mt. Amiata area (Tanelli 1983).

Different types of poly-metallic ore deposits are found in the Colline Metallifere, as well as the Apuan Alps and Elba Is. Among these, pyrite-barite-Fe oxides (hematite and magnetite) stratabounds of epigenetic-sedimentary origin, Cu-Zn-Pb volcano-sedimentary ores and Cu-Pb-Zn(Ag) skarn mineralizations (e.g. in Campiglia Marittima area) are noteworthy to be mentioned (Tanelli 1977, 1983). Some of the main Tuscan mining districts, in particular those from the Apuan Alps, Colline Metallifere and Rio Marina (Elba Island), were investigated in the last decade in the framework of studies (e.g. Servida et al., 2009 and Raco et al., 2012 and references therein) aimed at evaluating and minimizing the environmental impact possibly induced by the presence of abandoned mine wastes and AMD waters flowing out from these sites.

The Libiola mine, located in the hinterland of Genoa (Liguria), along the Gromolo River, was an important pyritechalcopyrite-sphalerite mining district, already known from the Bronze Age and economically exploited starting from the 17th century. The mineralization was prevalently associated with the outcropping ophiolitic lithologies, pertaining to the Ligurian Units l.s. (e.g. pillow basalt breccias, gabbros, serpentinites, cherts and limestones), being concentrated at the tectonic contact between the brecciated basalts and the overlying serpentinites (Marini et al. 2003b; Dinelli et al. 2001 and references therein). Mining activity ended in 1965 and recently the presence of mine wastes and low-pH waters was assessed (e.g. Dinelli et al. 2001; Marini et al. 2003b and references therein).

Geochemical features

The geochemical features of selected acidic waters (15), related to the already mentioned areas, are listed in Table 1 (see next page) while their sampling location is reported in Fig.1.

Water samples include cold springs charged with a CO2- (H_2S) -dominated free-gas phase (i.e. samples # 1, 2, 3, 4, 6 are hypothermal springs (# 2) or bubbling gas pools), hot boiling steam-heated pools from geothermal systems ("putizze", e.g. # 5) or volcanic-hydrothermal systems and associated with powerful jet steam-vents (e.g. # 7). Sample # 8 (i.e. Pozzo Vasca at Vulcano) is related to a steam-heated pool, whose fluids are supplied by a nearby dismissed geothermal exploratory well. Sample # 9 is from the submarine fumarolic field of Panarea, affected by continuous degassing and intermittent burst events over the last two decades. Samples # 10 and 14 (Elba), 11 (Apuan Alps), 12 (Mt. Amiata), 13 (Campiano area, Colline Metallifere) and 15 (Libiola) are acidic waters pertaining to the category of AMD, according to the definition proposed by Nordstrom and Alpers (1999), and are related to different abandoned mining districts from Tuscany and Liguria.

Temperatures are extremely variable (from 8.0 °C: # 12 to 133 °C: # 9) as well as the pH (from 1.30: # 6 to 5.79: # 2) and electrical conductivity (342 µS/cm: # 1 to 9,470 µS/cm: # 14) values. The TDS vs. pH diagram allows to recognize at least 3 different groups of acidic waters (Fig. 2). Most samples from geothermal and mining areas plot in a range of TDS values from about 5,000 to 15,000 mg/L and are characterized by pH < 4. The strongly acidic waters represent sometimes also the most saline ones (pH = 1.3 and TDS values up to 59,700 mg/L; sample # 6). Sample # 1 and 2 are instead the most diluted waters (Fig. 2) and are related to the Mt. Amiata area, being their emergence within the lower portion of the cold and shallow "volcanic" aquifer hosted in the Quaternary volcanics (mainly trachytes) of this extinct volcano (Doveri et al. 2012). The oxidation-reduction potential of the considered waters, expressed as Eh, displays variations ranging between 70 (# 8) and 713 (# 3; Tab. 1) mV.

The water chemistry is dominated by sulfate, which is the main species among the anionic solutes (Tab.1 and Fig. 3a), with concentrations up to 46,500 mg/L (sample # 6), followed by Cl- (up to 28,000 mg/L: # 9). Conversely, $HCO_3^$ is practically absent in all the waters as a consequence of their low-pH values, except for sample # 2 (32 mg/L), which has a pH of 5.79 and therefore it has to be regarded as weakly acidic. The main cationic species are represented by Ca²⁺, ranging between 9 mg/L (# 1) and 2,740 mg/L (# 9), and Na⁺, with contents up to 13,000 mg/L (# 9). Magnesium is up to 1,153 mg/L (# 14) whereas K⁺ and NH₄⁺ are from 0.21 (#15) and 810 mg/L (# 6) and up to 900 mg/L (# 5), respectively. The highest contents of F⁻ and Br⁻ are recorded in samples # 14 (60.6 mg/L) and # 9 (105 mg/L), whereas SiO₂ is up to 330

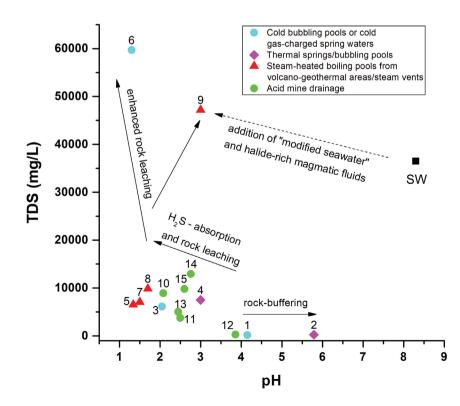


Fig. 2 - pH vs. TDS (mg/L) binary diagram of the selected water samples. The seawater field is also reported (Nordstrom et al. 1979).

Fig. 2 - Diagramma binario pH vs. TDS relativo alle acque selezionate. Viene anche riportato il campo relative all'acqua di mare (Nordstrom et al. 1979).

Acque Sotterranee - Italian Journal of Groundwater (2018) - AS27- 363: 33 - 47

Tab. 1 - Temperature (in °C), electrical conductivity (in μ S/cm), Eh (in mV) and concentration of the main, minor and trace constituents (in mg/L) of selected water samples. TDS values (in mg/L) were computed only on species available from literature. The geographic coordinates are in Gauss-Boaga, Roma Monte Mario 1. Legend: bp= bubbling pools; csg=cold springs with gas; tsg= thermal springs with gas; gp= gas pools; shp=steam-beated pools; AMD = acid mine drainage; sv= submarine vent; mine well; na=not analyzed; *=Fetot and Altot concentrations from MAC-GEO project. A column showing the reference source of the data is also provided. Data are from Minissale et al. (1997), Pierotti et al. (2017), Tassi et al. (unpublished), Duchi and Minissale (1992), Cinti et al. (2014), Valentino and Stanzione (2004), Aiuppa et al. (2000), Tassi et al. (2009), Servida et al. (2009), Raco et al. (2012), Dinelli et al. (2001). The analytical methods are those reported by Tassi et al. (2009), where the superscript numbers are corresponding to the water samples' IDs.

Tab. 1 - La tabella riporta i valori di concentrazione per i costituenti maggiori, minori ed in tracce disciolti nelle acque prese in esame. La temperatura è espressa in gradi Celsius, l'elettroconducibilità in µS/cm e l'Eh in mV. I valori di TDS e SiO₂ sono espressi in mg/L. I valori della TDS sono stati ricalcolati sulla base delle specie chimiche reperibili in letteratura. Nella tabella è presentata anche una colonna che fornisce la letteratura di riferimento relativa ai dati riportati. Sono riportate le coordinate geografiche in Gauss-Boaga, Roma Monte Mario 1. Legenda: bp= polle gorgoglianti; csg= sorgenti fredde ricche in gas; tsg= sorgenti termali con gas libero; gp= gas pools; shp=steam-heated pools; amd= drenaggio acido di miniera; sv= vent sottomarino; mw=pozzi minerari; na=non analizzato; *=le concentrazioni di Fetot e Altot sono riprese dai dati del progetto MAC-GEO . E' stata inclusa anche una colonna che riporta la bibliografia di riferimento adottata. I dati sono tratti da Minissale et al. (1997), Pierotti et al. (2017), Tassi et al. (unpublished), Duchi e Minissale (1992), Cinti et al. (2014), Valentino e Stanzione (2004), Aiuppa et al. (2000), Tassi et al. (2009), Servida et al. (2009), Raco et al. (2012), Dinelli et al. (2001). I metodi analitici sono quelli riportati in Tassi et al. (2009).

ID	Name	X_GBX	Y_GB	Туре	T (°C)	рН	CND	Eh	TDS	Ca ²⁺	Mg ²⁺	Na ⁺	K^{+}	$\mathrm{NH_{4}^{+}}$
1	Acquapassante - Amiata	1716542	4752544	csg	11	3.96	342	452	168	9	2.5	5.1	5.3	0.06
2	Fonte Bagnore- Amiata	1709666	4746969	tsg	21	5.79	379	319	235	28	8.3	21	16	0.04
3	Acquapuzzola Pienza	1717760	4771675	gp	11	2.05	5820	713	6140	581	143	98	15	<0.1
4	Vasca Sant'Albino	1728146	4772785	bp	26	3.00	6600	480	7492	454	160	103	31	na
5	Lagoni Rossi 4 (Larderello)	1645230	4780455	shp	94	1.34	na	na	6531	190	22	4.36	12	900
6	Solforata Marta	243698	4695095	bp	18	1.30	na	320	59700	1990	510	380	810	na
7	Pisciarelli 7 (La Solfatara)	1934102	4532572	shp	90	1.50	9415	na	7050	89	20	12	56	858
8	Pozzo Vasca (Vulcano Is.)	2020515	4268834	shp	87	1.70	na	70	9872	266	245	1776	191	na
9	Panarea (Bottaro)	2032023	4294216	sv	133	3.00	na	na	47200	2740	1000	13000	690	3.3
10	Rio Marina - Valle di Giove	1616190	4742462	amd	na	2.08	7540	592	8921	137	484	6.4	1.8	na
11	CRAP 2 (Stazzema mine)	1603267	4869594	amd	13	2.50	9450	na	3779	207	88	7.6	0.58	0.40
12	CR4 (Galleria VII)	1718482	4751481	amd	8	3.86	3780	75	305	42	6.4	7.9	3.9	0.18
13	CR 20 (Pozzo Serpieri)	1665593	4773845	mw	20	2.45	5230	363	5027	202	95	9.4	4.4	0.47
14	CR35 -Elba Is.	1616394	4741578	amd	30.5	2.76	9470	412	12945	245	1153	37	7.7	0.17
15	Libiola mine	1535849	4905871	amd	na	2.60	8000	590	9808	149	1080	41	0.21	na

mg/L (# 7). The trace metals are mainly represented by Fe_{tot} and Al_{tot} , whose concentrations range between 0.02 (# 1) and 4,080 mg/L (# 6) and between 0.003 (# 2) and 5,220 (# 6) mg/L, respectively.

According to the square (Fig. 3a) and triangular cationic diagrams (Fig. 3b), most waters can be ascribed to (i) a prevailing Ca(Mg)-SO₄ and/or (Fe+Al)-SO₄ and/or Mg(Ca)-SO₄ geochemical facies, particularly for those fluids related to both cold and thermal springs (including those related to bubbling pools; e.g. samples # 1, 2, 3, 4, 6) and those occurring in the mining areas (e.g. # 10, 11, 12, 13, 14, 15), ii) an alkaline Na-NH₄-SO₄ facies for those waters collected in correspondence to acidic steam-heated pools/steam vents (i.e. samples # 5, 7, 8) and iii) a Na-Cl facies from the submarine vent (# 9).

Origin of the acidic waters

Some authors, e.g. Guo et al. (2014), argued that some fundamental conditions are absolutely crucial to allow the presence of acidic thermal springs in hydrothermal areas, especially for those low-pH waters that show a direct input of magmatic fluids. A few main requirements were highlighted, as follows: (i) relatively shallow depth of the magma heating bodies; (ii) presence of a sufficient burden of volatiles of deep magmatic origin; (iii) absence of permeability barriers l.s. between the shallow and deep levels of the reservoir; (iv) proper angle of steepness of those vertically extended faults reaching the reservoir at depth.

In Italy, low-pH fluids are instead relatively common in both volcanic and hydrothermal systems and their peripheral areas, whose features depend on: the local geological-structural Tab. 1 - Temperature (in °C), electrical conductivity (in μ S/cm), Eb (in mV) and concentration of the main, minor and trace constituents (in mg/L) of selected water samples. TDS values (in mg/L) were computed only on species available from literature. The geographic coordinates are in Gauss-Boaga, Roma Monte Mario 1. Legend: bp= bubbling pools; csg=cold springs with gas; tsg= thermal springs with gas; gp= gas pools; shp=steam-beated pools; AMD = acid mine drainage; sv= submarine vent; mine well; na=not analyzed; *=Fetot and Altot concentrations from MAC-GEO project. A column showing the reference source of the data is also provided. Data are from Minissale et al. (1997), Pierotti et al. (2017), Tassi et al. (unpublished), Duchi and Minissale (1992), Cinti et al. (2014), Valentino and Stanzione (2004), Aiuppa et al. (2000), Tassi et al. (2009), Servida et al. (2009), Raco et al. (2012), Dinelli et al. (2001). The analytical methods are those reported by Tassi et al. (2009), where the superscript numbers are corresponding to the water samples' IDs.

Tab. 1 - La tabella riporta i valori di concentrazione per i costituenti maggiori, minori ed in tracce disciolti nelle acque prese in esame. La temperatura è espressa in gradi Celsius, l'elettroconducibilità in µS/cm e l'Eh in mV. I valori di TDS e SiO₂ sono espressi in mg/L. I valori della TDS sono stati ricalcolati sulla base delle specie chimiche reperibili in letteratura. Nella tabella è presentata anche una colonna che fornisce la letteratura di riferimento relativa ai dati riportati. Sono riportate le coordinate geografiche in Gauss-Boaga, Roma Monte Mario 1. Legenda: bp= polle gorgoglianti; csg= sorgenti fredde ricche in gas; tsg= sorgenti termali con gas libero; gp= gas pools; shp=steam-heated pools; amd= drenaggio acido di miniera; sv= vent sottomarino; mw=pozzi minerari; na=non analizzato; *=le concentrazioni di Fetot e Altot sono riprese dai dati del progetto MAC-GEO . E' stata inclusa anche una colonna che riporta la bibliografia di riferimento adottata. I dati sono tratti da Minissale et al. (1997), Pierotti et al. (2017), Tassi et al. (unpublished), Duchi e Minissale (1992), Cinti et al. (2014), Valentino e Stanzione (2004), Aiuppa et al. (2000), Tassi et al. (2009), Servida et al. (2009), Raco et al. (2012), Dinelli et al. (2001). I metodi analitici sono quelli riportati in Tassi et al. (2009).

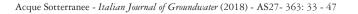
			1								
ID	Name	HCO3-	$(SO_4)^{2-}$	Cl-	F-	Br-	(NO ₃)	SiO ₂	Fe	Al	References
1	Acquapassante - Amiata	5.5	164	6	na	na	0.2	51	0.02*	12*	Minissale et al. 1997a
2	Fonte Bagnore- Amiata	32	106	16	na	na	9.8	90	<10*	0.003*	Minissale et al. 1997a
3	Acquapuzzola Pienza	abs	4680	74	na	na	na	109	390	44	Minissale et al. 1997a
4	Vasca Sant'Albino	abs	6600	138	6.20	0.12	0.5	na	na	na	Tassi et al. (unpub.)
5	Lagoni Rossi 4 (Larderello)	abs	5280	21	na	na	na	102	na	na	Duchi & Minissale 1992
6	Solforata Marta	abs	46500	62	4.70	< 0.01	< 0.01	na	4080	5220	Cinti et al. 2014
7	Pisciarelli 7 (La Solfatara)	abs	3300	7	1.40	na	na	330	129	54	Valentino & Stanzione 2004
8	Pozzo Vasca (Vulcano Is.)	abs	4200	2680	8.00	na	na	na	507	<10	Aiuppa et al. 2000
9	Panarea (Bottaro)	abs	1500	28000	17.40	105	6.9	136	na	na	Tassi et al. 2009
10	Rio Marina - Valle di Giove	abs	7370	18	na	na	0.7	na	903	na	Servida et al. 2009
11	CRAP 2 (Stazzema mine)	abs	2668	16	< 0.01	na	<0.5	22	750	19	Raco et al. 2012
12	CR4 (Galleria VII)	abs	176	13	0.13	na	<0.5	48	3.27	5	Raco et al. 2012
13	CR 20 (Pozzo Serpieri)	abs	3638	13	< 0.01	na	<0.5	80	808.06	177	Raco et al. 2012
14	CR35 -Elba Is.	abs	10098	54	60.6	na	<0.5	96	675	517	Raco et al. 2012
15	Libiola mine	abs	7000	533	na	na	na	na	775	230	Dinelli et al. 2001

setting, the composition of the outcropping magmatic rocks and the host-rock reservoirs.

Cold and thermal acidic waters

The chemistry of samples # 1 and 2, pertaining to a geochemical facies ranging from Ca(Na)-SO₄ and Ca(Mg)-SO₄ to Fe+Al(Ca,Mg)-SO₄, seems to be governed by prevailing water-rock interaction processes involving the volcanic rocks and locally meteoric-fed groundwater, affected by a significant influx of a deep sourced (CO₂-(H₂S)-dominated) gas phase (e.g. δ^{13} C-TDIC = -7.76 % vs. V-PDB in # 2; Frondini et al. 2009; Tassi et al. 2009; Pierotti et al. 2016, 2017). In particular, a more pronounced rock-buffer resulting in slightly higher pH values (Fig. 2) could be hypothesized for the weakly acidic Bagnore hypothermal water (# 2), likely due to faster kinetics

also linked to a relatively warmer temperature of this water with respect to sample # 1. Water samples (e.g. springs and bubbling pools) emerging in the Tuscan-Roman magmatic province generally have a strong structural control, being located along the main NE-SW trending trans-tensional tectonic lineaments (Pandeli et al. 2005; Brogi et al. 2010). These structures are indeed preferential pathways for the migration of large amounts of a CO₂-dominated gas phase that interacts with surficial aquifers. The source of this gas phase was hypothesized to be of crustal origin, released during the subduction of the Adria Plate (Martelli et al. 2004; Frondini et al. 2009) and related to thermo-metamorphic decarbonation processes with an additional contribution from a "metasomatized mantle" (e.g. average values of δ^{13} C-CO₂ = -3.8 ‰ vs. V-PDB; ³He/⁴He =0.214; δ^{15} N/¹⁴N = 5.42 ‰



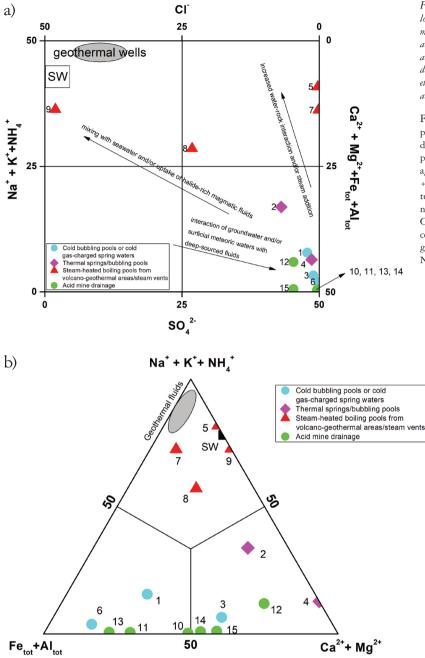


Fig. 3 - a) Modified Langelier-Ludwig square diagram. The lower x-axis reports SO42- while NH4+ is added to the alkalinemetals (left) and the sum of Fetot+Altot to the alkaline-earth metals (right). The geothermal fluids field (Minissale et al. 1997a) is also reported. b) $Ca^+Mg - Na^+ + K^+ + NH_4^+ - Fe_{tut} + Al_{tot}$ ternary diagram for the considered waters. The geothermal fluids (Minissale et al. 1997) and seawater (SW; Nordstrom et al. 1979) fields are also reported.

Fig. 3 - a) Diagramma quadrato di Langelier-Ludwig opportunamente modificato per la classificazione dei campioni di acque acide selezionate. L'asse inferiore delle ascisse riporta lo ione solfato (SO_4^{2-}), mentre lo ione $NH4^+$ è stato aggiunto ai metalli alcalini (sinistra) e la somma di Fe_{tot} + Al_{tot} ai metalli alcalini-terrosi (a destra). Viene riportato anche il campo di pertinenza dei fluidi geotermici (Minissale et al. 1997a). b) Diagramma ternario modificato $Ca^+Mg - Na^++K^++NH_4^+ - Fe_{tot}+Al_{tot}$ per le acque acide considerate. Vengono riportati i campi di pertinenza dei fluidi geotermici (Minissale et al. 1997a) e dell'acqua di mare (SW; Nordstrom et al. 1979).

and $^{40}{\rm Ar}/^{36}{\rm Ar}$ = from 295 to >328; Minissale et al. 1997a, Minissale, 2004). This is also consistent with the isotopic data reported by Cinti et al. (2014) for the $\delta^{34}{\rm S-H_2S(g)}$ values (+9.3 to +11.4 ‰, vs. V-CDT), clearly pointing out a hydrothermal origin for H₂S, formed via thermochemical reduction (at T < 200 °C) of buried Triassic carbonate-evaporite sequences (e.g. mainly anhydrites) hosting the geothermal aquifers in the area.

An additional supergenic oxidation of hydrogen sulfides is also likely. The oxidation is triggered by prevailing oxidizing conditions (e.g. Eh values are up to 713 mV: sample # 3; Table 1) and/or Fe(II)-Fe(III) redox reactions, involving Fehydroxides of the rock matrix and leading to a complete conversion of $H_2S(g)$ to $SO_4^{2-}(liq)$, as confirmed by the δ^{34} S-SO₄ values (-6.9 to - 5.9 ‰ vs. V-CDT of sample # 2; Pierotti et al. 2016), and shown in Fig. 4a. This process is possibly responsible for the SO₄-enrichment showed by the bubbling pools in the Mt. Amiata area and northern Latium (Frondini et al. 2009).

Whenever a non-negligible amount of Ca-bearing minerals (e.g. plagioclase) or volcanic glass is supplied by the geological substratum, on which an emission is emplaced, the pH decrease, due to the interaction with the acidic gases, can weakly be buffered (Fig. 2; Pierotti et al. 2016). Alternatively, the interaction with turbiditic-siliciclastic sedimentary units l.s. (e.g. Ca(Na)-HCO₃ or Na(Ca)-HCO₃ "acque acetose" springs reported by Cinti et al. 2014) can be invoked. Otherwise, strongly acidic values down to 2.05 are easily reached, e.g.

samples # 3, 4 (Table 1), producing Ca(Fe)-SO₄ and/or (Fe+Al) (Ca,Mg)-SO₄ compositions (e.g. # 6), these waters being also strongly enriched in dissolved metals due to the particularly low pH (1.3).

Steam-heated pools

100

10

SO /CI (molar ratio)

Samples # 5, 7 and 8, from the westernmost portion of the Larderello geothermal area, Solfatara crater and Vulcano Is., respectively, can be grouped together as they are represented by those acidic and sulfate-bearing emissions, normally defined as "steam-heated" pools (Giggenbach 1988), typical of high-temperature systems. Fluids from these hot boiling pools (e.g. T up to 94 °C, # 5) show relatively high TDS (e.g. 9,872 mg/L in sample # 8) and very low pH values (e.g. 1.34 in # 5; Fig. 2). The composition is dominated by the presence of high amounts of both SO_4^{2-} (up to 5,280 mg/L, in # 5) and NH_4^+ (e.g. 900 mg/L in # 5), respectively (Table 1; Fig.3 a-b). Differently from the deep, neutral-

Rock-buffer and dilution by meteoric water

(oxidation of S-bearing fluids)

Steam heated pools- formed by absorption and supergenic oxidation of a separated and H_S-enriched steam phase

> Cold bubbling pools or cold gas-charged spring waters Thermal springs/bubbling pools Steam-heated boiling pools from volcano-geothermal areas/steam

Acid mine drainage

chloride geothermal brines that are preferentially enriched in Li and B (Duchi and Minissale 1992), the chemistry of these fluids reveals the occurrence of continuous interactions between a shallow aquifer fed by local meteoric waters (e.g. $\delta^{18}O = + 3.8 \pm 1.3 \%$ vs. V-SMOW and $\delta^{2}H = +6.5 \pm$ 2.2‰ vs. V-SMOW; Valentino et al. 1999) and an uprising hydrothermal/magmatic and ammonia-bearing steam phase. The gas phase is dominated by CO₂ and H₂S: 92.84 % and 5.62 %, respectively, in # 5 (Duchi and Minissale, 1992) and 99.13% and 0.44 %, respectively, in # 7 (Capaccioni et al. 1993), the latter characterized by sulfur of magmatic origin ($\delta^{34}S = -0.1 \%$ Valentino et al., 1999).

Moreover, whilst the most acidic magmatic compounds (e.g. SO2, HCl) suffer "gas scrubbing" processes at deeper levels within a so-called "primary neutralization zone" (Giggenbach, 1988), usually characterized by δ^{18} O-shifted geothermal brines (D'Amore and Bolognesi 1994), the H₂Srich separated steam phase is instead affected by condensation at shallow depth (Figs. 3a,b and 4a).

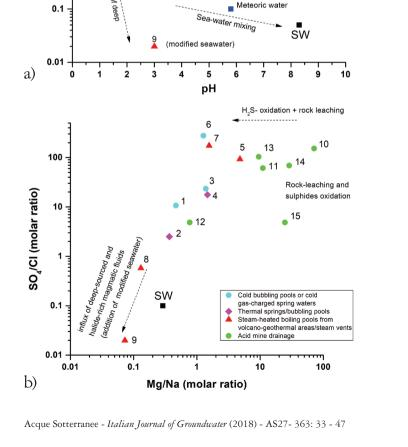


Fig. 4 - a) pH vs. SO_4^{2-}/Cl (expressed as molar ratios). b) Mg^{2+}/Na^+ vs. SO_4^{2-}/Cl (expressed as molar ratios) binary diagrams for the considered waters. The meteoric (Gambardella et al. 2005) and sea (SW; Nordstrom et al. 1979) water fields are also reported.

Fig. 4 - Grafici binari: a) pH vs. SO_4^{2-}/Cl^- espresso come rapporto molare) e b) Mg^{2+}/Na^+ vs. SO_4^{2-}/Cl^- (espressi come rapporti molari) per le acque considerate. Vengono riportati i campi di pertinenza dei fluidi geotermici (Minissale et al. 1997a) e dell'acqua di mare (SW; Nordstrom et al. 1979).

DOI: 10.7343/as-2018-363

According to Valentino and Stanzione (2004), H_2S is then converted to SO_4 by a multi-step supergenic oxidation process, as further supported by the isotopic values of the Pisciarelli steam and waters (e.g. $\delta^{34}S = -1.3 \pm 0.3 \%$ vs. V-CDT; Valentino et al. 1999). In addition, a minor contribution to the oxidation of S-bearing compounds from microbial communities (e.g. Sulfobacillus) living in close proximity to pool rims and/or fumarolic orifices of Solfatara crater (Crognale et al. 2018) seems to be likely.

When this process occurs in a carbonate-depleted environment (e.g. Neogene covers as at # 5 sampling site and/or on silicified escarpments of the fumarolic fields from Larderello) or in hydrothermalized substratum (e.g. at Solfatara and Pisciarelli, # 7), the pH values are not efficiently buffered, also due to the strong gas fluxes (Cardellini et al. 2017; Chiodini et al. 2017).

In such conditions, a neo-formation mineral assemblage, typical of an "argillic" hydrothermal-alteration facies, is found, prevalently consisting of alunite, opal, halotrichite, letovicite, alunogen, tschermigite and native sulfur. On one hand, the formation of Mg-bearing clays and kaolinite is prevented by the increase of cations concentration (increased Mg solubility) and on the other hand, by the Na, K removal from the solution (Valentino et al. 1999; Valentino and Stanzione, 2003; 2004), as confirmed by their relatively high SO_{42} /Cl⁻ and Mg^{2+}/Na^+ molar ratios (Fig. 4b).

Conversely, at the sampling site # 8 (Pozzo Vasca) in the area of Baia di Levante-Vulcano Porto (Vulcano Is.), a similar paragenesis was encountered on both surface and drilling cores from exploratory drillings (Capaccioni et al. 1995, 2001; Fulignati et al. 1996), with the only exception of the abundant occurrence of kaolinite, associated with native sulfur and smectite. The argillic facies of hydrothermal origin occurring at this site is the result of strong rock-leaching. The sulfate composition is likely due to the oxidation of H_2S , which could also be generated by alkaline hydrolysis of iron sulfides from the shallow aquifers (e.g. marcasite and pyrrhotite; Capaccioni et al. 2001).

An enhanced absorption of halide-rich fluids of magmatic origin was hypothesized (Capasso et al. 2001) for this sample (Fig.4a-b), although a strong but temporally intermittent contribution of the local seawater to the chemistry of this hot shallow aquifer cannot be ruled out (Aiuppa et al. 2000; Capasso et al. 2001). A more or less direct steam condensation process was therefore envisaged by Aiuppa et al. (2000) and Capasso et al. (2001) for the shallow groundwater body beneath the Baia di Levante plain; this might indeed represent a kind of "outflow" zone for volcanic condensates from the surficial hydrothermal system of La Fossa volcanic edifice.

The Panarea submarine fumarolic field underwent a period of volcanic crisis, namely the "gas burst", which occurred in November 2002, when a strong increase of Cl- in waters was simultaneously accompanied by a sharp decrease of the pH values, the latter likely due to a deep magmatic end-member input of HCl-bearing fluids. Sample # 9 collected in 2006 from the submarine vents of Panarea Is. represents a hightemperature (133 °C, Table 1; Tassi et al. 2009) volcanic endmember. According to the high concentrations of Cl⁻ and Ca²⁺ (28,000 and 2,740 mg/L, respectively; Table 1) and those of B (177 mg/L: Tassi et al. 2009), the Na/Cl ratios up to 2.5 and the low Mg²⁺/Na⁺ and SO₄²⁻/Cl⁻ molar ratios (Fig. 4b), the presence of an ongoing mixing process between a Ca²⁺rich deep end-member and a local "concentrated" seawater (by boiling and vapor loss) was suggested by Tassi et al. (2009). This is also consistent with a solution oversaturated in $CaSO_4$, particularly at the interface between the shallow SO_4^{2-} -rich seawater end-member and the Ca-rich deep one, where a consequent precipitation of anhydrite is favored. The low pH values further confirm an exhausted buffering capacity by the host rocks, all converted in hydrothermal mineral phases and amorphous silica (Tassi et al. 2009), consistent with the highest concentration of SiO2 (136 mg/L; Table 1) measured in this sample.

During subsequent geochemical surveys, carried out after the 2002 gas blast, the system appeared to be affected by different events of deep degassing, never reaching a steadystate; currently a "normal" hydrothermal activity is reported (Tassi F., unpublished data).

Differently from the already mentioned active volcanic areas, to the best of our knowledge, acidic waters of geothermal origin with pH < 4 are apparently absent in other systems from the Neapolitan area, such as Vesuvio and Ischia, although a structural control, operated by regional tectonics, on the types and chemistry of the emissions was assessed (Federico et al. 2004; Di Napoli et al. 2009). Although the presence of some steam-heated waters (weakly acidic, pH around 5.5) from a shallow thermal aquifer at Ischia was reported, the lack of strongly acidic fluids is likely to be ascribed to a greater influence from the local seawater, which is able to efficiently mix with and buffer the deep-sourced thermal fluids (Di Napoli et al. 2009). The isotopic data from these weakly acidic hydrothermal waters clearly point out the contribution by local seawater ($\delta^{18}O = 0.54 \%$ vs. V-SMOW and $\delta^2 H = 2 \%$ vs. V-SMOW; Di Napoli et. 2009).

Mine Waters

The definition of "acidic waters" was provided by Nordstrom and Alpers (1999a), who classified as belonging to this category all those low-pH fluids from mining areas usually showing pH values in a range comprised between -3.5 and 5 and enriched in sulfate, iron and aluminum with TDS grazing values of around 200 g/L (Nordstrom and Alpers 1999b).

The main process recognized to be responsible for AMD is the oxidative dissolution of sulfides (e.g. pyrite and pyrhotite; e.g. Blowes et al. 2003 and references therein). Physicochemical factors (e.g. O_2 , pH, Eh) and the presence/absence of bacteria and archea (e.g. Acidithiobacillus ferrooxidans) may accelerate the conversion of Fe²⁺ to Fe³⁺ and that of S²⁻ to SO₄²⁻ (e.g. Nordstrom and Southam 1997; Nordstrom 2011b). Fe⁺³ is a strong oxidant that has the capability to release H⁺ to the solution with a ratio of 16:1 moles for each available mole of pyrite.

The acidic waters listed in Table 1 and related to different Italian mining districts pertain to three main chemical facies (Fig. 3): (i) Ca(Mg)-SO₄ (sample # 12); (ii) Mg(Fe+Al)-SO₄ (# 14,15) and (iii) Fe+Al(Ca,Mg)-SO₄ (# 10,11, 13). These are cold and strongly acidic waters, characterized by pH values as low as 2.08 (# 10) and electrical conductivity up to 9,470 µS/cm (sample # 14) (Table 1 and Fig. 2). The high concentrations of sulfate (10,098 mg/L in # 14) likely refer to dissolution processes of polymetallic sulfides. The SO42-/Cl- and Mg^{2+}/Na^{+} molar ratios as well as the Fe_{rot} and (Fe_{rot}+Al_{tot}) contents (Table 1; Figs. 3 and 4b), the latter particularly high for samples # 10, 13, 14 and 15, are reflecting waterrock interactions involving Mg²⁺-, Fe⁻ and Al-rich lithologies. This is consistent with the geological setting, affected by the occurrence of large outcrops of mineralized ophiolitic units (e.g. mineralized serpentinites, gabbros and basalts; Dinelli et al. 2001; Raco et al. 2012). An additional contribution to the Al concentrations from meta-siliciclastic rocks of the Verrucano group s.l. for sample # 14 is likely (Servida et al. 2009), consistent with a general oversaturation of these waters in insoluble Al-bearing sulfate species (Raco et al. 2012). Therefore, also according to the findings of Raco et al. (2012), it is possible to state that processes involving the degradation of mine wastes and oxidation of polymetallic sulfides (e.g. oxidative dissolution) are to be regarded as the main source of the AMD fluids reported in this work.

Environmental impacts of the acidic water

Acidic waters related to geothermal environments rarely impact the surrounding population, because of their limited areal extension. Contrarily, some other studies dealing with the geochemical characterization of the main decommissioned mining districts from central-northern Italy (e.g. Dinelli et al. 2001; Marini et al. 2003b; Servida et al. 2009; Raco et al. 2012) pointed out some outstanding issues: (i) the existence of environmental threats represented by the almost complete neglect of certain mining areas; (ii) a consequent lack of a prompt and continuous monitoring process after their closure; (iii) the costs related to their remediation and (iv) the difficulty in providing always straightforward and effective solutions to the problems.

The above-mentioned geochemical surveys indeed evidenced the potential hazard due to the presence of abandoned mine spoils and tailings (e.g. Dinelli et al. 2001; Marini et al. 2003b; Servida et al. 2009; Raco et al. 2012) having a positive and possibly long-lasting NAPP (Net Acid Producing Potential; Servida et al. 2009). Additionally, strongly acidic drainage waters, that are formed by the interaction of meteoric waters with the exposed mine wastes, may also be able to flow out from the source site (e.g. from mining boreholes, wells, tunnels), likely posing serious concerns about the integrity of the local eco-systems (Dinelli et al. 2001; Marini et al. 2003b for the Libiola-Gromolo River case study; Raco et al. 2012, for Merse River).

Fortunately, despite all the assessments confirming the local occurrence of pollution, a real and so-called "environmental

disaster" on a larger scale is unlikely (Dinelli et al. 2001; Marini et al. 2003b; Raco et al. 2012). This important result was achieved mainly by a correct employment of some of those biotic "active" and/or abiotic "passive" remediation technologies proposed by Johnson and Hallberg (2005).

Nevertheless, even though such interesting solutions such as the use of chemically reactive cartridges (e.g. those designed by Raco et al. 2012) were suggested by some authors to solve environmental issues, several dismissed and polluted mining districts in Italy, not mentioned in this work, are still waiting for remediation activities to be undertaken.

Concluding Remarks

This work was aimed at summarizing the results obtained by different authors on the main processes leading to the formation of acidic waters in Italy. The 15 selected samples, chosen as representative, were related to both volcanicgeothermal areas, from North to South: Larderello and Mt. Amiata geothermal fields, Vicano-Cimino Complexes, Solfatara crater (Campi Flegrei), Vulcano and Panarea Is. (Aeolian Islands) and mining districts: Libiola mine (Liguria), Stazzema (Apuan Alps), Colline Metallifere and Elba Island (Tuscany).

According to the geochemical features of the acidic waters considered in this study, two different processes were recognized as dominant, as follows:

- a dominant supergenic abiotic and/or biotic oxidation of gaseous sulfur species (e.g. mainly H₂S of hydrothermal origin) in hydrothermal and volcanic environments;
- ii. an oxidative dissolution of polymetallic sulfides, via predominantly abiotic redox processes in all the mentioned mining districts.

Different studies pinpointed the importance of: a) monitoring activities to control groundwater quality (e.g. in peripheral portions of geothermal systems) or alternatively b) responsible and scientifically-based management actions for those dismissed mining sites after their industrial closure, in order to avoid exaggerate remediation-related expenses.

The same authors highlighted the presence of polluted areas around the former mining areas, even though no hazard for the population was currently detected. Moreover, physically and chemically-based remediation technologies were successfully applied in different sites (REF!!), in order to minimize the related environmental impacts.

Nevertheless, despite the likely harmful potential of acidic waters to the environment, their composition and geochemical processes (still poorly constrained) are 'fascinating and intriguing', suggesting that future studies are expected to be carried out along with a compilation of database where the Italian acidic fluids are to be listed.

Acque Sotterranee - Italian Journal of Groundwater (2018) - AS27- 363: 33 - 47

REFERENCES

- Aiuppa A, Dongarrà G, Capasso G, Allard P (2000) Trace elements in the thermal groundwaters of Vulcano Island (Sicily), Journal of Volcanology and Geothermal Research 98:189-207.
- Baldi P, Bellani S, Ceccarelli A, Fiordelisi A, Squarci P, Taffi L (1995)
 Geothermal anomalies and structural features of southern Tuscany
 World geothermal Congress Proceedings Florence, Italy, May 1995, 1287-1291.
- Barberi F, Hill DP, Innocenti F, Luongo G, Treuil M (1984) The 1982– 1984 Bradyseismic Crisis at Phlegrean Fields. Bulletin of Volcanology Special Issue 47: 175-185.
- Barberi F, Neri G, Valenza M, Villari L (1991) 1987–1990 unrest at Vulcano. Acta Vulcanologica 1: 95–106.
- Barberio MD, Barbieri M, Billi A, Doglioni C, Petitta M (2017) Hydrogeochemical changes before and during the 2016 Amatrice-Norcia seismic sequence (central Italy). Nature DOI:10.1038/s41598-017-11990-8
- Barelli A, Cappetti G, Stefani G, (1995c) Results of deep drilling in the Larderello–Travale/Radicondoli geothermal area. In: Proceedings World Geothermal Congress 1995, Florence, Italy, 1275–1278.
- Barelli A, Ceccarelli A, Dini I, Fiordelisi A, Giorgi N, Lovari F, Romagnoli P (2010) A review of the Mt. Amiata geothermal system (Italy). In: Proceedings World Geothermal Congress, Bali, Indonesia, 1-4.
- Batini F, Brogi A, Lazzarotto A, Liotta D and Pandeli E (2003) Geological features of Larderello–Travale and Mt Amiata geothermal areas (southern Tuscany Italy). Episodes 26: 239–244.
- Beccaluva L, Gabbianelli G, Lucchini F, Rossi PL, Savelli C (1985) Petrology and K/At ages of volcanics dredged from the Eolian seamounts: implications for geodynamic evolution of the southern Tyrrhenian sea, Earth Planetary Science Letters 74: 187-208.
- Bertani R (2016) Geothermal power generation in the world 2010–2014 update report. Geothermics 60: 31–43.
- Bertani R, Bertini G, Cappetti G, Fiordelisi A, Marocco BM (2005) An update of the Larderello–Travale/Radicondoli deep geothermal system. In: Proceedings World Geothermal Congress 2005, Antalya, Turkey.
- Bienkowski R, Torres-Alvarado IS, Hinderer M (2005) Geochemical modeling of acid fluids in Los Humeros geothermal field, Mexico. Proceedings of the World Geothermal Congress 2005. Antalya, Turkey, 24-29 April 2005
- Blowes DW, Ptacek CJ, Jambor JL Weisener CG (2003) The geochemistry of acid mine drainage. Treatise on geochemistry 9: 612.
- Brogi A, Liotta D, Meccheri M, Fabbrini L (2010) Transtensional shear zones controlling volcanic eruptions: the Middle Pleistocene Mt Amiata volcano (inner Northern Apennines, Italy). Terra Nova 22: 137-146.
- Burgassi PD, Ceron P, Ferrara GC, Sestini G, Toro B (1970) Geothermal gradient and heat flow in the Radicofani region (east of Monte Amiata, Italy). Geothermics 2: 443-449.
- Calamai A, Cataldi R, Squarci P, Taffi L (1970) Geology, geophysics and hydrogeology of the Monte Amiata Geothermal Fields. Geothermics, Special Issue 1: 1-9.
- Calanchi N, Tranne CA, Lucchini F, Rossi PL (1999) Geological map of the Island of Panarea and Basiluzzo, Aeolian island, 1:10000 scale. G.N.V., Siena.
- Caliro S, Caracausi A, Chiodini G, Ditta M, Italiano F, Longo M, Minopoli C, Nuccio PM, Paonita A, Rizzo A (2004) Evidence of a new magmatic input to the quiescent volcanic edifice of Panarea, Aeolian Islands, Italy. Geophysical Research Letters, doi:10.1029/2003GL019359.
- Caliro S, Chiodini G, Moretti R, Avino R, Granieri D, Russo M, Fiebig J (2007). The origin of the fumaroles of La Solfatara (Campi Flegrei, South Italy). Geochimica et Cosmochimica Acta 71: 3040-3055, doi: 10.1016/j.gca.2007.04.007.

- Capaccioni B, Martini M, Mangani F (1995) Light hydrocarbons in hydrothermal and magmatic fumaroles: hints of catalytic and thermal reactions. Bulletin of Volcanology 56: 593-600.
- Capaccioni B, Martini M, Mangani F, Giannini L, Nappi G, Prati F (1993) Light hydrocarbons from volcanic areas and geothermal fields. Geochemical Journal 7: 7-17.
- Capaccioni B, Tassi F, Vaselli O (2001) Organic and inorganic geochemistry of low temperature gas discharges at the Baia di Levante beach, Vulcano Island, Italy. Journal of Volcanology and Geothermal Research 108: 173-185.
- Capaccioni B, Tassi F, Vaselli O, Poreda R (2007) Submarine gas burst at Panarea Island southern Italy, on November, 3, 2002: a magmatic versus hydrothermal episode. Journal of Geophysical Research 112, doi: 10.1029/2006JB004359.
- Capaccioni B, Tassi F, Vaselli O, Tedesco D, Rossi PL (2005) The November 2002 degassing event at Panarea Island, Italy: the results of a 5 months geochemical monitoring program. Annal of Geophysics 48: 755-765.
- Capasso G, D'Alessandro W, Favara R, Inguaggiato S, Parello F (2001) Interaction between the deep fluids and the shallow groundwaters on Vulcano island (Italy). Journal of Volcanology and Geothermal Research 108: 187-198.
- Capasso G, Favara R, Francofonte S, Inguaggiato S (1999) Chemical and isotopic variations in fumarolic discharge and thermal waters at Vulcano Island (Aeolian Islands, Italy) during 1996: evidence of resumed volcanic activity. Journal of Volcanology and Geothermal Research 88: 167-175.
- Capasso G, Favara R, Inguaggiato S (1997) Chemical features and isotopic composition of gasous manifestations on Vulcano Island, Aeolian Islands, Italy: An interpretative model of fluid circulation. Geochimica et Cosmochimica Acta 61: 3425-3440.
- Caprarelli G, Tsutsumi M, Turi B (1997) Chemical and isotopic signatures of the basement rocks from the Campi Flegrei geothermal field (Naples, southern Italy): inferences about the origin and evolution of its hydrothermal fluids. Journal of Volcanology and Geothermal Research 73: 63-82.
- Cardellini C, Chiodini G, Frondini F, Avino R, Bagnato E, Caliro S, Lelli M, Rosiello A (2017) Monitoring diffuse volcanic degassing during volcanic unrests: the case of Campi Flegrei (Italy). DOI:10.1038/ s41598-017-06941-2
- Chiarantini L, Rimondi V, Bardelli F, Benvenuti M, Cosio C, Costagliola P, Di Benedetto F, Lattanzi P, Sarret, G (2017) Mercury speciation in Pinus nigra barks from Monte Amiata (Italy): An X-ray absorption spectroscopy study. Environmental Pollution 227: 83-88
- Chiodini G, Avino R, Caliro S, Minopoli C (2011) Temperature and pressure gas geoindicators at the Solfatara fumaroles (Campi Flegrei). Annal of Geophysics. 54: 151–160.
- Chiodini G, Cioni R, Marini L, Panichi C (1995) Origin of the fumarolic fluids of Vulcano Island, Italy and implications for volcanic surveillance. Bulletin of Volcanology 57: 99-110.
- Chiodini G, Giudicepietro F, Vandemeulebrouck J, Aiuppa A, Caliro S, De Cesare W, Tamburello G, Avino R, Orazi M, D'Auria L (2017) Fumarolic tremor and geochemical signals during a volcanic unrest. Geology, 45: 1131-1134.
- Chiodini G, Selva J, Pezzo E, Marsan D, Siena L, D'Auria L, Bianco F, Caliro S, De Martino P, Ricciolino P, Petrillo Z (2017) Clues on the origin of post-2000 earthquakes at Campi Flegrei caldera (Italy). Nature Scientific reports DOI:10.1038/s41598-017-04845-9
- Chiodini G, Todesco M, Caliro S, Del Gaudio C, Macedonio G, Russo M (2003) Magma degassing as a trigger of bradyseismic events: the case of Phlegrean Fields (Italy). Geophysical Research Letters doi. org/10.1029/ 2002GL016790.
- Cidu R, Dadea C, Desogus P, Fanfani L, Manca PP, Orrù G (2012). Assessment of environmental hazards at abandoned mining sites: a case study in Sardinia, Italy. Applied geochemistry, 27(9), 1795-1806.

- Cinti D, Tassi F, Procesi M, Bonini M, Capecchiacci F, Voltattorni N, Vaselli O, Quattrocchi F (2014) Fluid geochemistry and geothermometry in the unexploited geothermal field of Vicano-Cimino Volcanic District (Central Italy). Chemical Geology 371: 96-114.
- Cipriani C, Tanelli G (1983) Risorse minerarie e industria estrattiva in Toscana. "Mineral resources and mining industry". La Colombaria, Firenze, 48: 1-4.
- Crognale S, Venturi S, Tassi F, Rossetti S, Rashed H, Cabassi J, Capecchiacci F, Nisi B, Vaselli O, Morrison HG, Sogin ML, Fazi S (2018) Microbiome profiling in extremely acidic soils affected by hydrothermal fluids: the case of the Solfatara Crater (Campi Flegrei, southern Italy). FEMS Microbiology Ecology, doi: 10.1093/femsec/ fiy190.
- D'Amore F, Bolognesi L (1994) Isotopic evidence for a magmatic contribution to fluids of the geothermal systems of Larderello, Italy and The Geysers, California. Geothermics 23: 21-32.
- De Astis G, Evoluzione vulcanologica e magmatologica dell'isola di Vulcano (Isole Eolie). "Volcanological and magmatological evolution of Vulcano (Eolie Islands)". Ph.D. thesis. Dipartimento di Geomineralogia, Università di Bari, Bari, Italy, 1995.
- De Astis G, La Volpe L, Peccerillo A, Civetta L (1997) Volcanological and petrological evolution of Vulcano island (Aeolian Arc, southern Tyrrhenian Sea) Journal of Geophysical Research 102:8021-8050.
- De Vivo B, Rolandi G, Gans PB, Calvert A, Bohrson WA, Spera FJ, Belkin HE (2001) New constraints on the pyroclastic eruptive history of the Campanian volcanic Plain (Italy). Mineralogy and Petrology 73: 47-65, doi: 10.1007/s007100170010.
- Deino AL, Orsi G, De Vita S, Piochi M (2004) The age of the Neapolitan Yellow Tuff caldera forming eruption (Campi Flegrei caldera - Italy) assessed by 40Ar/39Ar dating method. Journal of Volcanology and Geothermal Research 133: 157-170, (doi: 10.1016/S0377-0273(03)00396-2).
- Di Napoli R, Aiuppa A, Bellomo S, Brusca L, D'Alessandro W, Gagliano Candela E, Longo M, Pecoraino G, Valenza M (2009) A model for Ischia hydrothermal system: Evidences from chemistry of thermal groundwaters, Journal of Volcanology and Geothermal Research 186: 133-159.
- Dinelli E, Lucchini F, Fabbri M, Cortecci G (2001) Metal distribution and environmental problems related to sulfide oxidation in the Libiola copper mine area (Ligurian Apennines, Italy). Journal of Geochemical Exploration 74: 141-152.
- Dini A, Gianelli G, Puxeddu M, Ruggieri G (2004) Origin and evolution of Pliocene–Pleistocene granites from the Larderello geothermal field (Tuscan Magmatic Province, Italy). Lithos 81: 1–31.
- Dini A, Gianelli G, Puxeddu M, Ruggieri G (2005) Origin and evolution of Pliocene–Pleistocene granites from the Larderello geothermal field (Tuscan Magmatic Province, Italy). Lithos 81: 1-31.
- Doveri M, Nisi B, Cerrina Feroni A, Ellero A, Menichini M, Lelli M, Masetti G, Da Prato S, Principe C, Raco B (2012) Geological, hydrodynamic and geochemical features of the volcanic aquifer of Mt. Amiata (Tuscany, central Italy): an overview. Acta Vulcanologica 24: 51-72.
- Duchi V, Minissale A, Manganelli M (1992) Chemical composition of natural deep and shallow hydrothermal fluids in the Larderello geothermal field. Journal of Volcanology Geothermal Research 49: 313-328.
- Duchi V, Minissale A, Rossi R (1986) Chemistry of thermal springs in the Larderello-Travale geothermal region, southern Tuscany, Italy. Applied Geochemistry 1: 659-667.
- Feasby DG, Tremblay GA, Blanchette M (1991) The Mine Environment Neutral General Drainage (MEND) Program. In Proceedings of the 2nd International Conference on the MEND Abatement of Acidic Drainage. Montreal, Quebec

- Federico C, Aiuppa A, Favara R, Gurrieri S, Valenza M (2004) Geochemical monitoring of roundwaters (1998–2001) at Vesuvius volcano (Italy). Journal of Volcanology and Geothermal Research 133: 81-104.
- Federico C, Aiuppa A, Favara R, Gurrieri S, Valenza, M (2004). Geochemical monitoring of groundwaters (1998–2001) at Vesuvius volcano (Italy). Journal of Volcanology and Geothermal Research 133: 81-104.
- Francalanci L, Manetti P, Peccerillo A (1989) Volcanological and magmatologica evololution of Stromboli volcano(Aeolian Islands):The roles of fractional crystallization, magma mixing, crustal contamination and source heterogeneity. Bulletin of Volcanology 51: 355-378.
- Francalanci L, Taylor SR, McCulloch MT, Woohead J (1993) Geochemical and isotopic variations in the calc-alkaline rocks of Aeolian Arc (southern Italy): Constraints on the magma genesis, Contrib. Mineralogy and Petrology 113: 300-313.
- Frau F (2000) The formation-dissolution-precipitation cycle of melanterite at the abandoned pyrite mine of Genna Luas in Sardinia, Italy: environmental implications. Journal of mineral Sciences 64:995-1006. DOI: https://doi.org/10.1180/002646100550001
- Frondini F, Caliro S, Cardellini C, Chiodini G, Morgantini N (2009) Carbon dioxide degassing and thermal energy release in the Monte Amiata volcanic-geothermal area (Italy). Applied Geochemistry 24: 860–875.
- Fulignati P, Gioncada A, Sbrana A (1998) Geologic model of the magmatic-hydrothermal system of Vulcano (Aeolian Islands, Italy). Mineralogy and Petrology 62: 195-222.
- Gabbianelli G, Gillot PV, Lanzafame G, Romagnoli C, Rossi PL (1990) Tectonic and volcanic evolution of Panarea, Aeolian islands, Italy. Marine Geology 92: 313–326.
- Gabbianelli G, Romagnoli C, Rossi PL, Calanchi N (1993) Marine geology of the Panarea-Stromboli area Eolian Archipelago, Southeastern, Tyrrhenian Sea. Acta Vulcanologica 3: 11–20.
- Gambardella B, Marini L, Baneschi I (2005) Dissolved potassium in the shallow groundwaters circulating in the volcanic rocks of central-southern Italy. Applied geochemistry 20: 875-897.
- Gamberi F, Marani PM, Savelli C, (1997) Tectonic, volcanic and hydrothermal features of submarine portion of Eolian Arc (Tyrrhenian sea). Marine Geology 140: 167–181.
- Gianelli G, Laurenzi MA (2001) Age and cooling rate of the geothermal system of Larderello. Geothermal Resources Council Transactions 25: 731-735.
- Gianelli G, Puxeddu M, Batini F, Bertini G, Dini I, Pandeli E, Nicolich R (1988) Geological model of a young volcano-plutonic system: the geothermal region of Monte Amiata (Tuscany, Italy). Geothermics 17: 719-734.
- Giggenbach WF (1988) Geothermal solute equilibria Derivation of Na–K–Mg–Ca geoindicators. Geochimica et Cosmochimica Acta 52: 2749–2765.
- Giggenbach WF, Garcia NP, Londoño AC, Rodriguez LV, Rojas NG, Calvache MLV (1990) The chemistry of fumarolic vapor and thermal-spring discharges from the Nevado del Ruiz volcanicmagmatic-hydrothermal system, Colombia. Journal of Volcanology and Geothermal Research 42:13–39.
- Guglielminetti M (1986) Mofete geothermal fields. Geothermics 15: 781–790.
- Guo Q, Nordstrom DK, McCleskey RB (2014) Towards understanding the puzzling lack of acid geothermal springs in Tibet (China): Insight from a comparison with Yellowstone (USA) and some active volcanic hydrothermal systems. Journal of Volcanology and Geothermal Research 288: 94-104.
- Hedenquist JW, Aoki M (1991) Meteoric interaction with magmatic discharges in Japan and the significance for mineralization. Geology 19:1041–1044

Acque Sotterranee - Italian Journal of Groundwater (2018) - AS27- 363: 33 - 47

- Inguaggiato S, Mazot A, Diliberto IS, Inguaggiato C, Madonia P, Rouwet D, Vita F (2012) Total CO₂ output from Volcano island (Aeolian Islands, Italy). Geochemistry Geophysics Geosystems 13: 1-19, doi: 10.1029/2011GC003920.
- Johnson DB, Hallberg KB (2003) The microbiology of acidic mine waters. Research in Microbiology 154: 466-473.
- Keller J (1980) The island of Vulcano. Rendiconti Società Italiana Mineralogia e Petrologia 36: 369–414.
- Lanzafame G, Rossi PL (1984) Evidenze di attività tettonica recente a Panarea, Eolie: implicazioni vulcanologiche. "Evidences of recent tectonics in Panarea, Eolie: volcanological implications" Geologica Romana 23: 131–139
- Lattanzi P (2006) Dispersione di "metalli pesanti" in aree minerarie. *"Dispersion of "heavy metals" in mining areas".* Rendiconti Accademia Nazionale delle Scienze detta dei XL . Memorie di Scienze Fisiche e Naturali 30: 109-124
- Lattanzi P (1999) Epithermal precious metal deposits of Italy an overview. Mineralium Deposita 34: 630-638.
- Laurenzi MA, Villa IM (1987) ⁴⁰Ar/³⁹Ar chronostratigraphy of Vico ignimbrites. Periodico di Mineralogia 56: 285–293.
- MAC-GEO Project (2010) "Indagine geochimica ed isotopica delle acque termo- ed oligo-minerali dell'area amiatina "Geochemicalisotopic investigation of the thermal and fresh-waters from the Mt. Amiata area". Regione Toscana, 45 pp. (In Italian).
- Marini L, Fung AY, Sanchez E (2003a) Use of reaction path modeling to identify the processes governing the generation of neutral Na-Cl and acidic Na-Cl-SO₄ deep geothermal liquids at Miravalles geothermal system, Costa Rica. Journal of Volcanology and Geothermal Research 128:363–387
- Marini L, Saldi G, Cipolli F, Ottonello G, Zuccolini MV (2003b) Geochemistry of water discharges from the Libiola mine, Italy. Geochemical Journal 37: 199-216.
- Martelli M, Nuccio PM, Stuart FM, Burgess R, Ellam RM, Italiano F (2004) Helium – strontium isotope constraints on mantle evolution beneath the Roman Comagmatic Province, Italy. Earth Planetary Science Letters 224: 295–308.
- Minissale A (1991) The Larderello geothermal field: a review. Earth-Science Reviews 31: 133-151.
- Minissale A (2004) Origin, transport and discharge of CO₂ in Central Italy. Earth-Science Reviews 66: 89–141.
- Minissale A A (2018) A simple geochemical prospecting method for geothermal resources in flat areas. Geothermics 72: 258-267.
- Minissale A, Evans W, Magro G, Vaselli O (1997a) Multiple source components in gas manifestations from north–central Italy. Chemical Geology 142: 175–192.
- Minissale A, Magro G, Vaselli O, Verrucchi C, Perticone I (1997b) Geochemistry of water and gas discharges from the Mt. Amiata silicic complex and surrounding areas (central Italy), Journal of Volcanology and Geothermal Research 79: 223-251.
- Minissale A, Vaselli O, Mattash M, Montegrossi G, Tassi F, Ad-Dukhain A, Kalberkamp U, Al- Sabri A, Al-Kohlani T (2013) Geothermal prospecting by geochemical methods in the Quaternary volcanic province of Dhamar (central Yemen). Journal of Volcanology and Geothermal Research 249: 95-108.
- Nicoletti M (1969) Datazioni argon-potassio di alcune vulcaniti delle regioni vulcaniche Cimina e Vicana. "Argon-Potassium dating of some volcanic sequences from the Vicano-Cimino volanic district" Periodico di Mineralogia 38: 1–20.
- Nisi B, Vaselli O, Tassi F, de Elio J, Ortega M, Caballero J, Rappuoli D, Mazadiego LF (2014) Origin of the gases released from Acqua Passante and Ermeta wells (Mt. Amiata, central Italy) and possible environmental implications for their closure. Annals of Geophysics 57: 1-16.
- Nordstrom DK (2011a) Hydrogeochemical processes governing the origin, transport and fate of major and trace elements from mine wastes and mineralized rock to surface waters. Applied Geochem-

istry 26: 1777-1791

- Nordstrom DK (2011b) Mine waters: Acidic to circumneutral. Elements 7: 393-398.
- Nordstrom DK, Alpers CN (1999a) Geochemistry of acid mine waters. In: Plumlee GS, Logsdon MJ (eds) The Environmental Geochemistry of Mineral Deposits. Reviews in Economic Geology 6A: 133-160
- Nordstrom DK, Alpers CN (1999b) Negative pH, efflorescent mineralogy, and consequences for environmental restoration at the Iron Mountain Superfund site, California. Proceedings of the National Academy of Sciences 96: 3455-3462.
- Nordstrom DK, McCleskey RB, Ball JW (2009) Sulfur geochemistry of hydrothermal waters in Yellowstone National Park: IVAcid–sulfate waters. Applied Geochemistry 24:191–207
- Nordstrom DK, Plummer LN, Wigley TML, Wolery ThJ, Ball JW, Jenne EA, Bassett RL, Crerar DA, Florence TM, Fritz B, Hoffman M, Holdren Jr GR, Lafon GM, Mattigod SV, McDuff RE, Morel F, Reddy MM, Esposito G, Thrailkill J (1979) A comparison of computerized chemical models for equilibrium calculations in aqueous systems. In: E. A. Jenne (ed.), Chemical Modeling in Aqueous Systems, Washington dc (USA) («American Chemical Society Symposium Series»), 857-892.
- Nordstrom DK, Southam G (1997) Geomicrobiology of sulfide mineral oxidation. In: Banfi eld JF, Nealson KH (eds) Geomicrobiology: Interactions between Microbes and Minerals. Reviews in Mineralogy 35: 361-390.
- Pandeli E, Bertini G, Castellucci P, Morelli M, Monechi S (2005) The sub-Ligurian Ligurian units of the Mt. Amiata geothermal region (south-eastern Tuscany): new stratigraphic and tectonic data and insights into their relationships with the Tuscan Nappe. Bollettino della Società Geologica Italiana Vol. Spec. 3: 55–71.
- Perini G, Conticelli S, Francalanci L, Davidson JP (2000) The relationship between potassic and calc-alkaline post-orogenic magmatism at Vico volcano, central Italy. Journal of Volcanology and Geothermal Research 95: 247–272.
- Pierotti L, Cortecci G, Gherardi F (2016) Hydrothermal gases in a shallow aquifer at Mt. Amiata, Italy: insights from stable isotopes and geochemical modelling. Isotopes in Environmental and Health Studies 52: 414-426.
- Pierotti L, Gherardi F, Facca G, Piccardi L, Moratti G (2017) Detecting CO2 anomalies in a spring on Mt. Amiata volcano (Italy). Physics and Chemistry of the Earth 98: 161-172.
- Raco B, Nisi B, Vaselli O, Masetti G, Tassi F, Rolla M (2012) Geochimica delle acque di miniera: dall'origine alla mitigazione. "Geochemistry of mine waters: from the source to the mitigation" (report CREA Project). Report Progetto CREA, Regione Toscana, 283 pp.
- Rimondi V, Bardelli F, Benvenuti M, Costagliola P, Gray JE, Lattanzi P (2014) Mercury speciation in the Mt. Amiata mining district (Italy): Interplay between urban activities and mercury contamination. Chemical Geology 380: 110-118.
- Rimondi V, Chiarantini L, Lattanzi P, Benvenuti M, Beutel M, Colica A, Costagliola P, Di Benedetto F, Gabbani G, Gray JE, Pandeli E, Pattelli G, Paolieri M, Ruggieri G (2015) Metallogeny, exploitation and environmental impact of the Mt. Amiata mercury ore district (Southern Tuscany, Italy). Italian Journal of Geosciences 134: 323-336.
- Rimondi V, Gray JE, Costagliola P, Vaselli O, Lattanzi P (2012) Concentration, distribution, and translocation of mercury and methylmercury in mine-waste, sediment, soil, water, and fish collected near the Abbadia San Salvatore mercury mine, Monte Amiata district, Italy. Science of the total environment 414: 318-327
- Romagnoli P, Arias A, Barelli A, Cei M, Casini M (2010) An updated numerical model of the Larderello–Travale geothermal system, Italy. Geothermics 39: 292–313.
- Rosi M, Sbrana A (Eds.) (1987) Phlegrean Fields. CNR, Quad. Ric. Sci., 114, 175 pp.

- Rosi M, Sbrana M, Principe C (1983) The Phlegrean Fields: Structural evolution, volcanic history and eruptive mechanism. Journal of Volcanology and Geothermal Research 17:273-288.
- Scandone R, Bellucci F, Lirer L, Rolandi G (1991) The structure of the Campanian Plain and the activity of the Neapolitan volcanoes (Italy). Journal of Volcanology and Geothermal Research 48: 1-31.
- Servida D Grieco G, De Capitani L (2009) Geochemical hazard evaluation of sulphide-rich iron mines: the Rio Marina district (Elba Island, Italy). Journal of Geochemical Exploration 100: 75-89.
- Sommaruga C (1984) Le ricerche geotermiche svolte a Vulcano negli anni '50 "The geothermal exploration carried out in Vulcano Is. in '50s". Rendiconti Società Italiana di Mineralogia e Petrologia 39: 355-366.
- Tanelli G (1977) I giacimenti a skarn della Toscana. "Skarn ores from Tuscany". Rendiconti SIMP 33: 875-903.
- Tanelli G (1983) Mineralizzazioni metallifere e minerogenesi della Toscana. "Mineralizations and Metallogeny in Tuscany" Memorie della Società. Geologica Italiana 25: 91-109.
- Tanelli G, Benvenuti M, Costagliola P, Dini A, Lattanzi P, Maineri C, Mascaro I, Ruggieri G (2001) The iron mineral deposits of Elba island: state of the art. Ofioliti 26: 239-248.
- Tassi F, Cabassi J, Calabrese S, Nisi B, Venturi S, Capecchiacci F, Giannini L, Vaselli O. (2016) Diffuse soil gas emissions of gaseous elemental mercury (GEM) from hydrothermal-volcanic systems: An innovative approach by using the static closed-chamber method. Applied Geochemistry 66: 234-241.
- Tassi F, Capaccioni B, Caramanna G, Cinti D, Montegrossi G, Pizzino L, Quattrocchi F, Vaselli O (2009) Low-pH waters discharging from submarine vents at Panarea Island (Aeolian Islands, southern Italy) after the 2002 gas blast: Origin of hydrothermal fluids and implications for volcanic surveillance, Applied Geochemistry 24: 246-254.
- Tassi F, Vaselli O, Cuccoli F, Buccianti A, Nisi B, Lognoli E, Montegrossi G (2009) A geochemical multi-methodological approach in hazard assessment of CO_2 -rich gas emissions at Mt. Amiata volcano (Tuscany, central Italy), Water Air Soil Pollution Focus 9: 117-127; doi:10.1007/s11267-008-9198-2.
- Valentino GM, Cortecci G, Franco E, Stanzione D (1999) Chemical and isotopic compositions of minerals and waters from the Campi Flegrei volcanic system, Naples, Italy. Journal of Volcanology and Geothermal Research 91: 329-344.

- Valentino GM, Stanzione D (2003) Source processes of the thermal waters of the Phlegraean Fields (Naples, Italy), by means of selected minor and trace elements distribution study. Chemical Geology 194: 245-274.
- Valentino GM, Stanzione D (2004) Geochemical monitoring of the thermal waters of the Phlegraean Fields. Journal of Volcanology and Geothermal Research 133: 261-289.
- Vaselli O, Higueras P, Nisi B, Esbrí JM, Cabassi J, Martínez-Coronado A, Tassi F, Rappuoli D (2013) Distribution of gaseous Hg in the Mercury mining district of Mt. Amiata (Central Italy): A geochemical survey prior the reclamation project. Environmental Research 125: 179-187.
- Vaselli O, Nisi B, Rappuoli D, Bianchi F, Cabassi J, Venturi S, Tassi F, Raco B (2015) Geochemical characterization of the ground waters from the former Hg-mining area of Abbadia San Salvatore (Mt. Amiata, central Italy): criticalities and perspectives for the reclamation process. Italian Journal of Geosciences 134: 23–31
- Vaselli O, Nisi B, Rappuoli D, Cabassi J, Tassi F (2017) Gaseous Elemental Mercury and Total and Leached Mercury in Building Materials from the Former Hg-Mining Area of Abbadia San Salvatore (Central Italy). International Journal of Environmental Research and Public Health 14: 425.
- Vaselli O, Rappuoli D, Nisi B, Bianchi F, Tassi F, Cabassi J, Giannini L, Magi F, Capecchiacci F, Maddii Vieri (2017) Geochimica delle acque di Galleria Italia (Abbadia San Salvatore, Siena). Pag.283-302. In: Principe C., Lavorini G., Vezzoli L Eds.- "Il Vulcano di Monte Amiata", Esa Ed. Firenze
- Vaselli O, Tassi F, Tedesco D, Poreda RJ, Caprai A (2011) Submarine and inland gas discharges from the Campi Flegrei (southern Italy) and the Pozzuoli Bay: geochemical clues for a common hydrothermal-magmatic source. Procedia Earth Planetary Sciences 4: 57–73.
- Venturi S, Tassi F, Bicocchi G, Cabassi J, Capecchiacci F, Capasso G, Vaselli O, Ricci A, Grassa F (2017) Fractionation processes affecting the stable carbon isotope signature of thermal waters from hydrothermal/volcanic systems: The examples of Campi Flegrei and Vulcano Island (southern Italy). Journal of Volcanology and Geothermal Research 345: 46-57 (doi: 10.1016/j.jvolgeores.2017.08.001).
- Villa I and Puxeddu M, 1994, Geochronology of the Larderello geothermal field: new data and the 'closure temperature' issue, Contributions to Mineralogy and Petrology 315: 415-426.